

ICAN Workshop 3 on Federated Coastal Atlases: Building on the interoperable Approach

Ronan Uhel

7 July – 9 July and 11 July Copenhagen, Denmark

management of coastal, marine and maritime resources

EU Recommendation on Integrated Coastal Zone Management - evaluation

Communication of 7 June 2007 An evaluation of Integrated Coastal Zone Management (ICZM) in Europe (COM(2007) 308 final)

6th Environment Action Programme - Marine Strategy

The Thematic Strategy on the Protection and Conservation of the Marine Environment (2005)

Maritime Strategy Framework Directive (adopted 14 May 2008)

Integrated Maritime Policy

Communication of 10 Oct 2007 "An Integrated Maritime Policy for the European Union" (the Blue Book) and Action plan (34 Actions) and Impact assessment

Global context

Global Earth Observation System of Systems (GEOSS) Towards UNEP – IOC regular process of global assessment of marine ecosystems ("Assessment of Assessments")

Bottom-line: Ecosystembased management

Other relevant EU policies to respond

Catchment/coastal integration

Water Framework Directive

Habitat and species protection

Natura2000, Marine Protected Areas

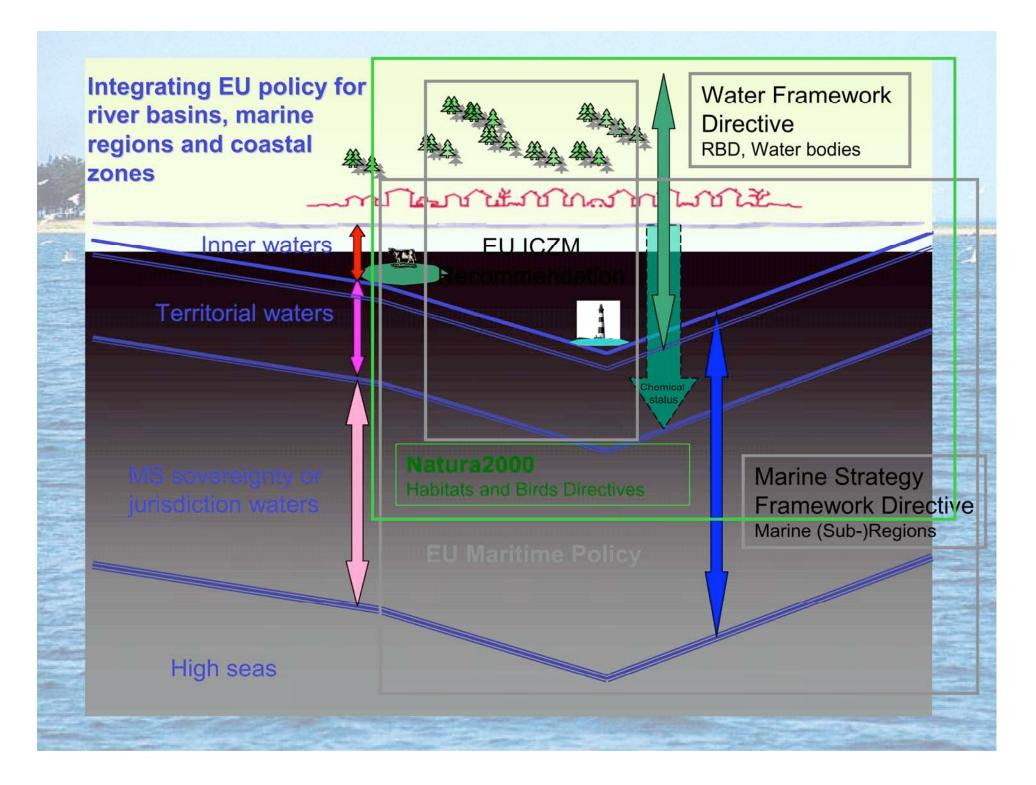
Adapting to coastal risks

Green paper Adapting to climate change in Europe 29 June 2007 (COM(2007) 354 final)

sustainable urban design, flood risk management, adaptive management

Focus on territorial and regional dimension of Europe's environment

- support territorial agenda of the EU by evaluation of environmental effectiveness of cohesion policies
- Green Paper on territorial cohesion (September 2008)



Maritime Policy: Main objectives

- •Enabling economic development without compromising the marine environment
- Making full use of knowledge and innovation in maritime affairs
- Delivering high quality of life in coastal regions
- Raising the visibility of maritime affairs
- •A maritime leadership role for Europe in the world

Maritime Policy: tools

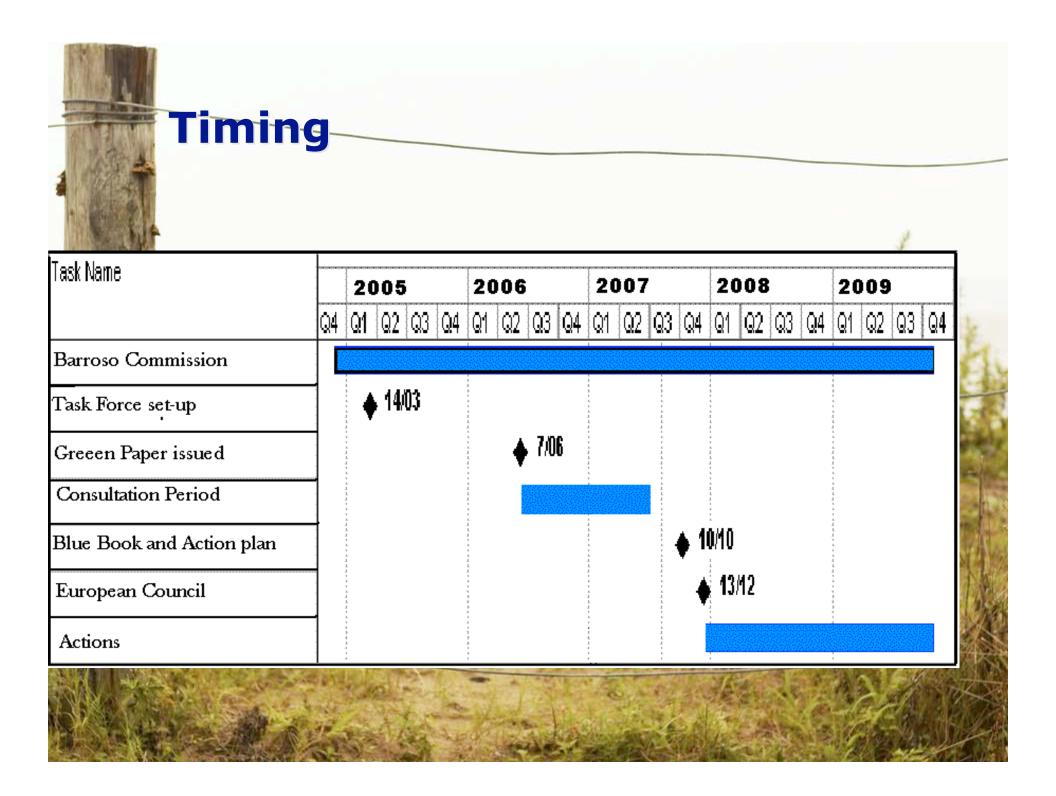
Governance tools

Ocean data Surveillance at sea Maritime spatial planning A cross-sectoral dialogue Best practice networks

Among others: Maritime transport without barriers Revision of seafarers working regulations Maritime Day

Cross-cutting policy too

Action Plan Reference	Timing
Action towards integration of Maritime Affairs across the EU	2008-2009
Regulatory obstacles	2008
Collective learning – exchange of best practice	2008-2009
Surveillance Activities	2007-2008
Maritime Spatial Planning and integrated coastal zone mana	gement 2008-2009
European Marine Observation and Data Network	2008-2009
Development of multi-sectoral clusters and regional c excellence	centres of maritime October 2007
Maritime Transport	2007-2008-2009
Strengthening careers and employment; the maritime sectors (a) Promotion of employment for Seafarers (b) Qualifications of seafarers (c) Exclusions of maritime professions from EU social legisla conditions	
Ports policy	18 October 2007-2008
Air Pollution by Ships	2007-2008-2009
Ship dismantling	2008



EEA: provide integrated marine

assessments

Preparing assessments

- Integrated marine assessment in the EEA's State-of-Environment report 2010, including existing suite of marine indicators
- Preparation for the marine component of the EEA 2012 Ecosystem Assessment

Data flow streamlining

 Streamlining information and data flows to the EEA from the relevant member countries

Support to Marine Strategy Framework Directive

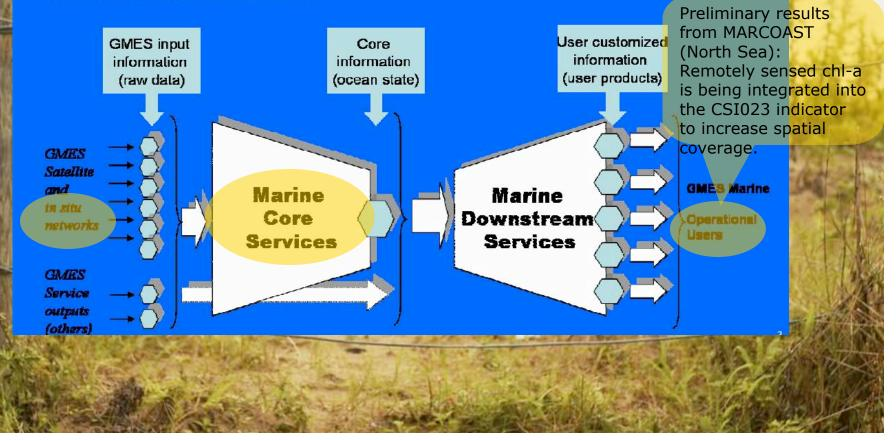
- European Marine Monitoring and Assessment informal WG (EMMA) Developing a 'converging' set of marine indicators, started under the EMMA process
- WISE-Marine to support the implementation of the MSFD

Global Monitoring for Environment and Security cooperation (GMES)

Support to Marine Core Service Implementation Group User feedback for GMES downstream services (ocean color CSI023) Marine in-situ monitoring systems and networks (support ISOWG)

Concept of GMES Marine Services

- Marine Core Service (MCS): baseline information (public good)
- Marine Downstream Services: specific information (public good & private needs/uses)
- Baseline information required (sometimes mandatory) for existing & new downstream services



Shared Environment Information System for Europe - Principles

information should be managed as close as possible to its source

information is provided once and shared with others for many purposes

data and information should be **readily accessible** to end-users to enable them to access it timely

information should be made available to the public after due consideration of the **appropriate level of aggregation**, given possible confidentiality constraints, and at national level in the **national language(s)**

Integrating EU policies ...

- Environment
- ✓ Transport
- ✓ Energy
- ✓ Fisheries
- ✓ Regional policy
- ✓ External Relations
- ✓ Entreprise
- ✓ Home Affairs (JLS)
- ✓ Employment
- ✓ Research



Broader context: overall maritime policy aims to foster economic and social sea-related opportunities in the context of a sustainable use of the seas



Atlas of the Seas

http://ec.europa.eu/maritimeaffairs/atlasseas-oceans_en.html